



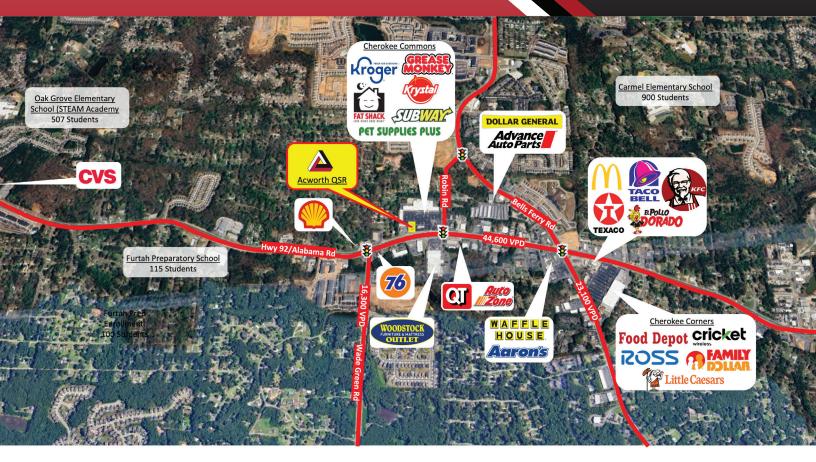
Megann C. Poe 470-210-6880 meg@dartretail.com

404-918-6270 Mark

Solarski mark.solarski@dartretail.com







DEMOGRAPHICS

1 MILE



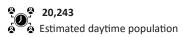










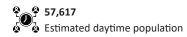
















DRIVE TIME POPULATION









90,275



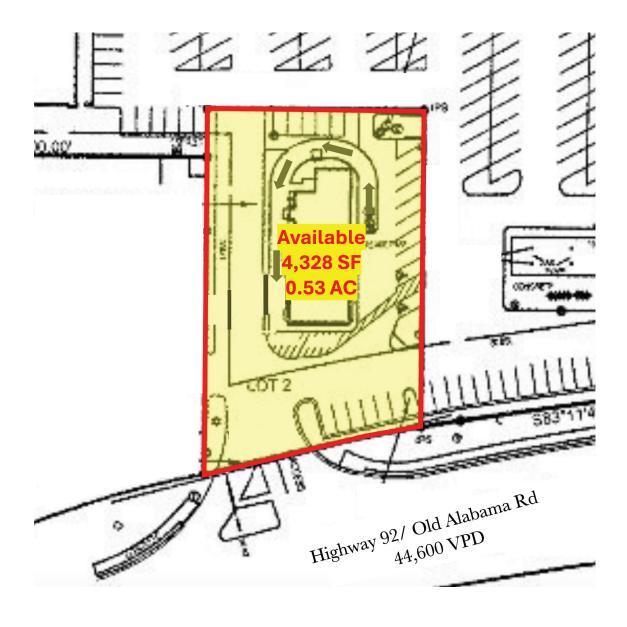


207,196



SITE PLAN

SUITE	TENANT	SIZE
Building	Available	4,328 SF







HIGHLIGHTS

- 4,328 SF standalone restaurant with drive-thru on 0.53 acres available for GL or BTS.
- Shadow-anchored by Cherokee Commons, a 104,000 SF shopping center with a high-volume Kroger.
- Nearby retailers include Food Depot, Ross Dress for Less, Krystal, McDonald's, Taco Bell, and Waffle House.
- Building is located on Highway 92 (44,600 VPD), close to the intersection at Wade Green Rd (16,300 VPD)
- Average household income is \$118,736 within 3 miles of the property.





44,600 on Highway 92/ Old Alabama Rd 16,300 on Wade Green Rd



Multiple points of egress with dedicated turn lanes from Highway 92. Cross-access from Robin Rd.



Signage options available.

